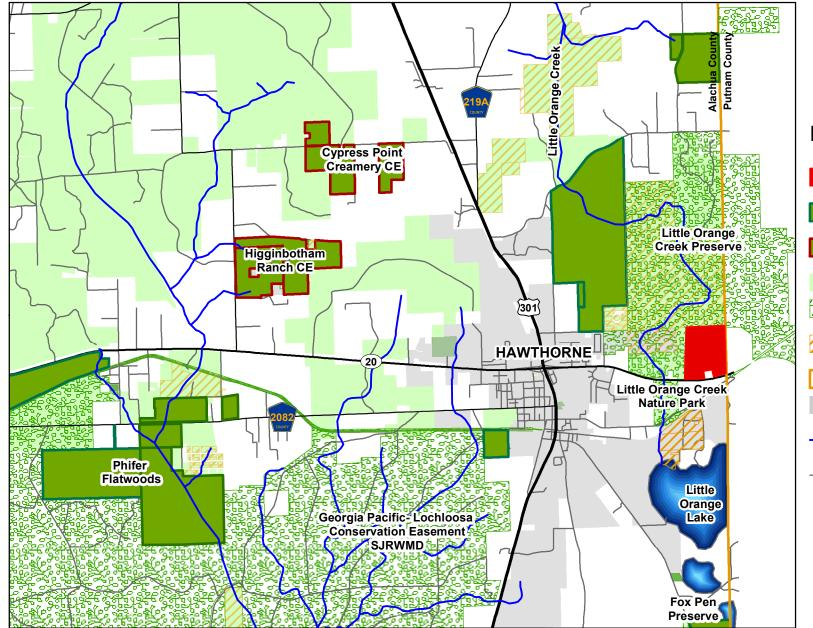
Lochloosa Creek Flatwoods - Weyerhaeuser LOCP **Location Map**





Legend

- Weyerhaeuser (133.99 ac.)
- **ACF Preserve**
- Conservation Easement
 - **ACF Project Areas**
- Conservation Lands
- **ACF** Active **Acquisition List**
- CountyBoundary
- **Municipal Boundaries**
- **Alachua County** Creeks
- Roads



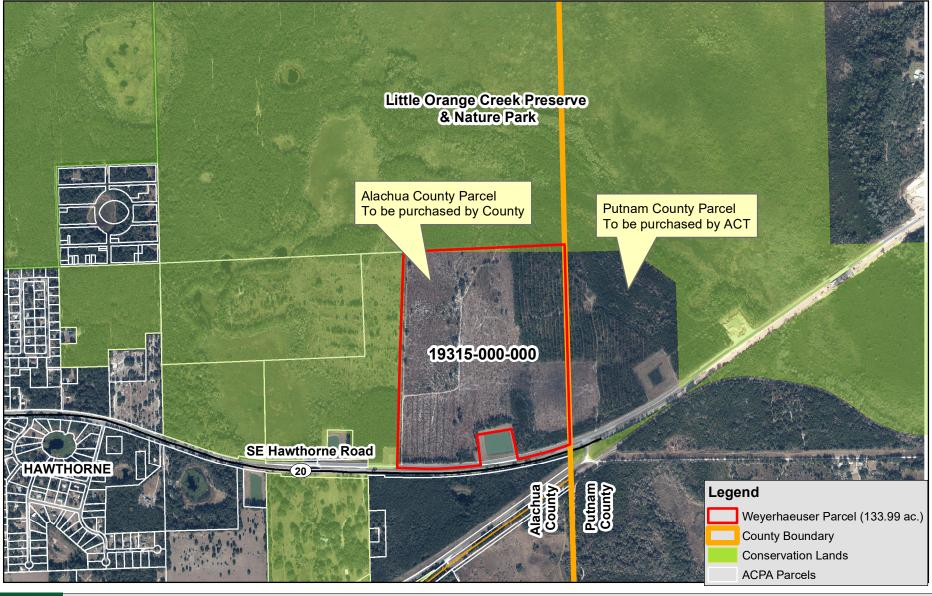


DISCLAIMER: This map and the spatial data it contains are made available as a public service, to be used for reference purposes only. The Alachua County Environmental Protection Department provides this information AS IS without warranty of any kind. The quality of the data is dependent on the various sources from which each data



Lochloosa Creek Flatwoods - Weyerhaeuser Little Orange Creek Parcel Map









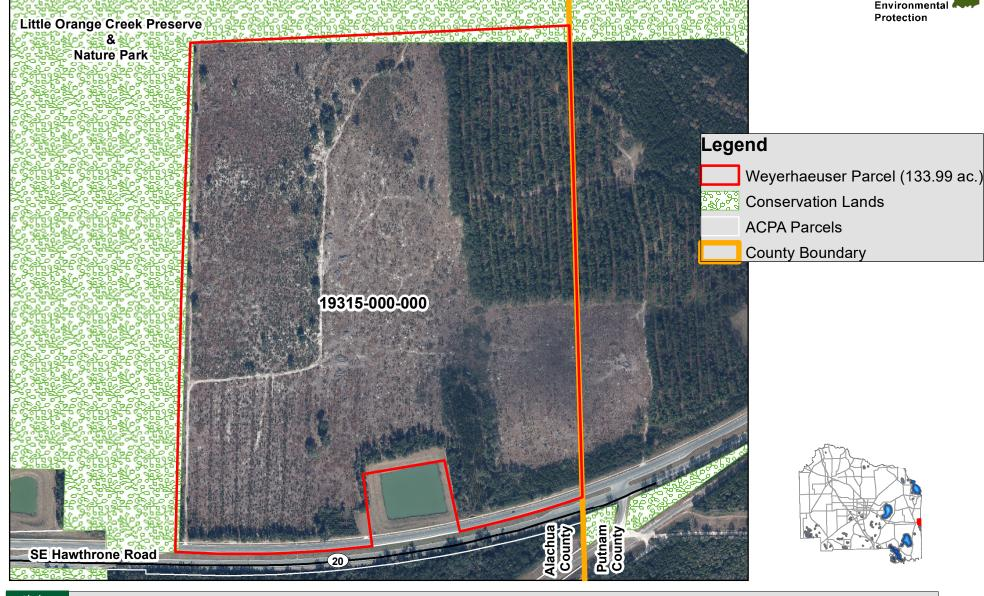
1,150 2,300

Feet 4,600

DISCLAIMER: This map and the spatial data it contains are made available as a public service, to be used for reference purposes only. The Alachua County Environmental Protection Department provides this information AS IS without warranty of any kind. The quality of the data is dependent on the various sources from which each data layer is obtained.

Lochloosa Creek Flatwoods - Weyerhaeuser Parcel Map





∃Feet

2,000







DISCLAIMER: This map and the spatial data it contains are made available as a public service, to be used for reference purposes only. The Alachua County Environmental Protection Department provides this information AS IS without warranty of any kind. The quality of the data is dependent on the various sources from which each data layer is obtained.