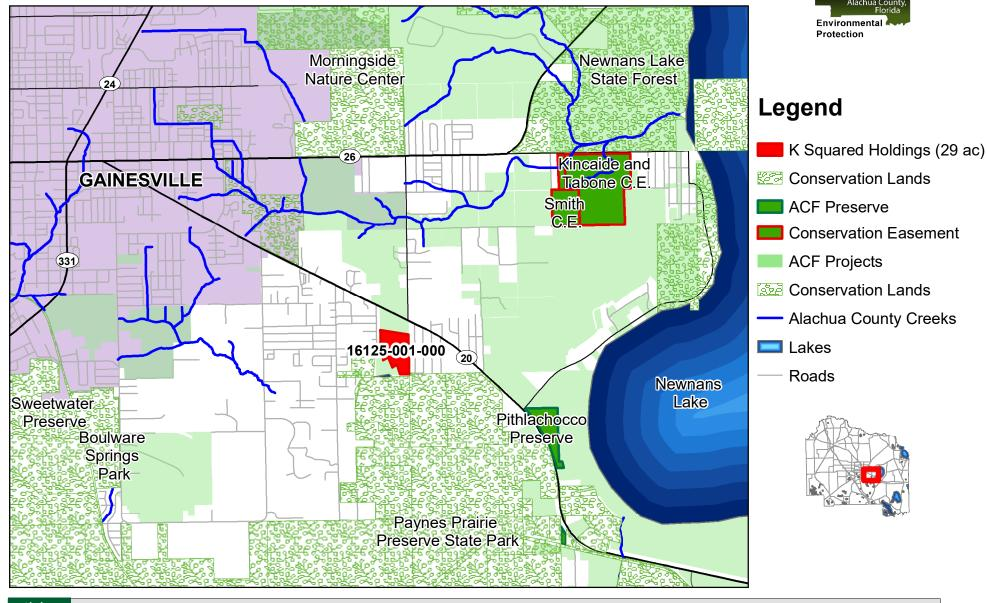

Lake Forest Creek - K Squared Holdings Location Map



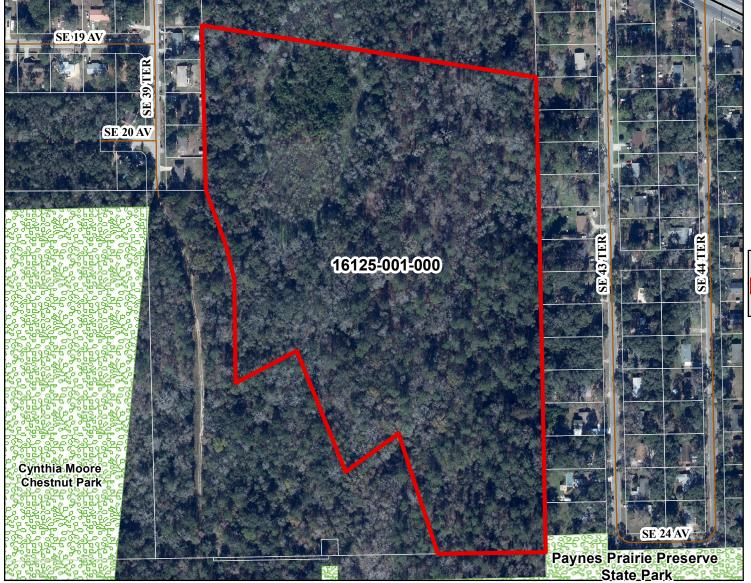






DISCLAIMER: This map and the spatial data it contains are made available as a public service, to be used for reference purposes only. The Alachua County Environmental Protection Department provides this information AS IS without warranty of any kind. The quality of the data is dependent on the various sources from which each data layer is obtained.

Lake Forest Creek - K Squared Holdings Parcel Map







K Squared Holdings (29 ac) **Conservation Lands**









Feet 250 500 1,000

DISCLAIMER: This map and the spatial data it contains are made available as a public service, to be used for reference purposes only. The Alachua County Environmental Protection Department provides this information AS IS without warranty of any kind. The quality of the data is dependent on the various sources from which each data layer is obtained.