

# **Alachua County Environmental Protection** Department **Stephen Hofstetter, Director October 17, 2024**



# Mission Statement

To support a community ethic of environmental resiliency and responsible environmental stewardship of the water, air, and living resources in Alachua County.

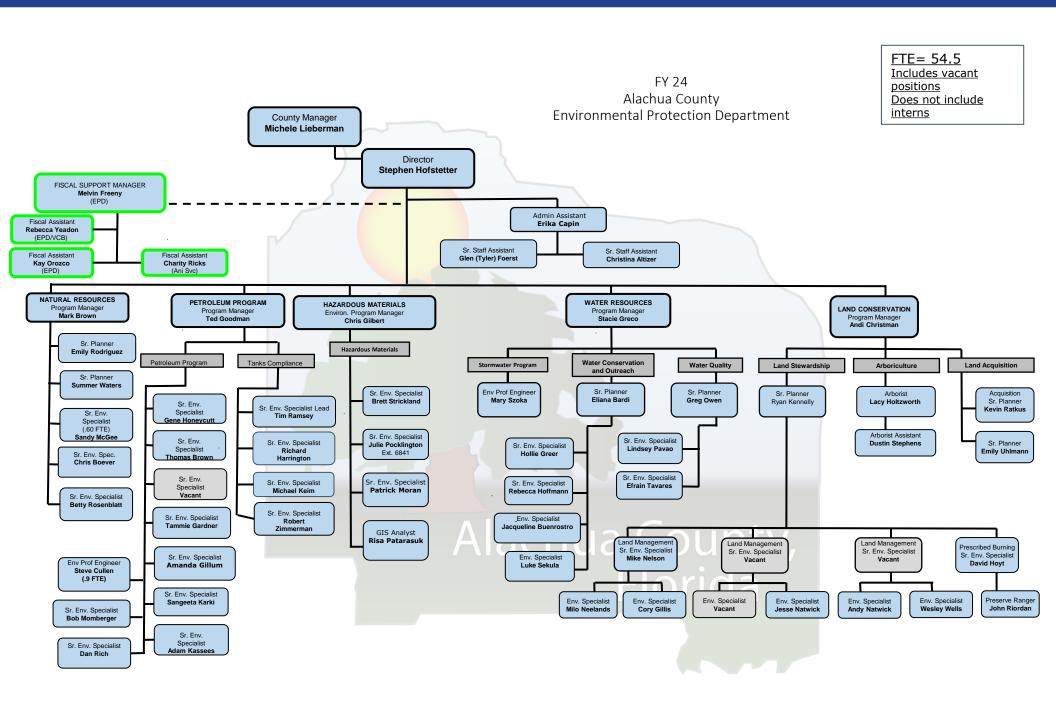




# **Citizen Advisory Boards**

- Environmental Protection Advisory Board (EPAC)
  - 11 Member (and 1 alternate)
- Land Conservation Board (LCB)
  - 12 members
- Citizen Climate Advisory Committee (CCAC)
  - 9 members





# **Water Resources Division**


- Water quality monitoring
- Complaints/illegal discharge response
- Outreach
- Water conservation
  - Irrigation
- Stormwater water quality chug
- Largely funded through grants and contracts



# **Education and Outreach (typical annual metrics)**

- Interactive presentations in schools
  - 110 events to reach ~2,800
- Public events
  - 51 events to reach ~112,000
- MyYardourWater.org and AlachuaCountyWater.org
   Websites
  - ~25,000 visits







# **New Activities for 2024**

- Rebates for upgrading existing septic systems
- "Decriminalize Weeds" Landscaping Education Campaign
- Irrigation tune ups and rebates
- Pesticide/herbicide sampling of the Santa Fe River and springs
- Nutrient sampling along Hogtown Creek

Alachua County, Florida

# Protecting the Natural Resources of Alachua County

- Public Inquiries
- Review applications for building activities
- Development project reviews - zoning, design plans, construction inspections and long-term compliance.
- Enforcement & Compliance
- Environmental Planning
- Multi-Agency & Municipality Collaboration

# Environment Citizen Assistance

enimuero

Enforcenter

eselopment

lianc

### What are Alachua County's natural resources?

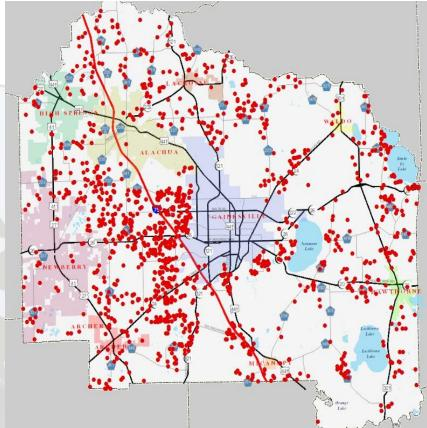


#### What are Alachua County's historical resources?



# Natural Resources Division

- 2023 Inquiries, Site Evaluations, Permit Application Reviews
- 774 inquiries
- 621 site evaluations
- 1369 building permits
- 79 development projects
- 42 projects in municipalities
- 18 enforcement cases



Building permit sites in unincorporated Alachua County with natural resources issues (red dots).

#### **Natural Resources Division** Additional Activities FY24 & FY25:

- Evaluation Comp Plan Update
- Climate Vulnerability Analysis
- Conduct Environmental Resource Assessments (ERA'S) -County-Sponsored Project Sites:
  - Cuscowilla Fire Station
  - Alachua Conservation (Office & Facilities Compound)
  - Archer Braid Trail Kanapaha
  - Disaster Debris Management Site
- Outreach
  - Environmental Protection Advisory Committee
  - World Wetlands Day
  - Art Contest
  - School & Camp Presentations





### Hazardous Materials Management Facility Inspections

- 1190 regulated facilities
- 400 inspections per year
- Compliance assistance
- Complaint investigations and response
- Enforcement of County, State & Federal regulations







### Protecting people, property and the environment



Hazardous Materials 24/7 Emergency Response to all Hazardous Materials Releases, Spills and Fires Monitor Remediation of 64 Contaminated Sites and 1 Superfund site

#### **Pollution Prevention Division – Storage Tanks Compliance**



- State-funded petroleum storage tank compliance inspection program.
- Prevent groundwater contamination.
- Sixteen-county service area managed by Alachua County.
- 1,815 registered petroleum storage tank facilities.
- 4 inspectors conduct 555 routine compliance inspections annually.
- Installation, closure, discharge, and complaint inspections.
- Funds 5 local jobs with a \$506,849 budget.

**Desired Outcome: Clean Water** 

**Alachua County Equity Advisory Board Presentation** 

**1 gallon** of gasoline can contaminate **1,000,000** gallons of water

#### Pollution Prevention Division – Storage Tanks Compliance 16-County Service Area



**Alachua County Equity Advisory Board Presentation** 

#### **Pollution Prevention Division - Petroleum Cleanup**

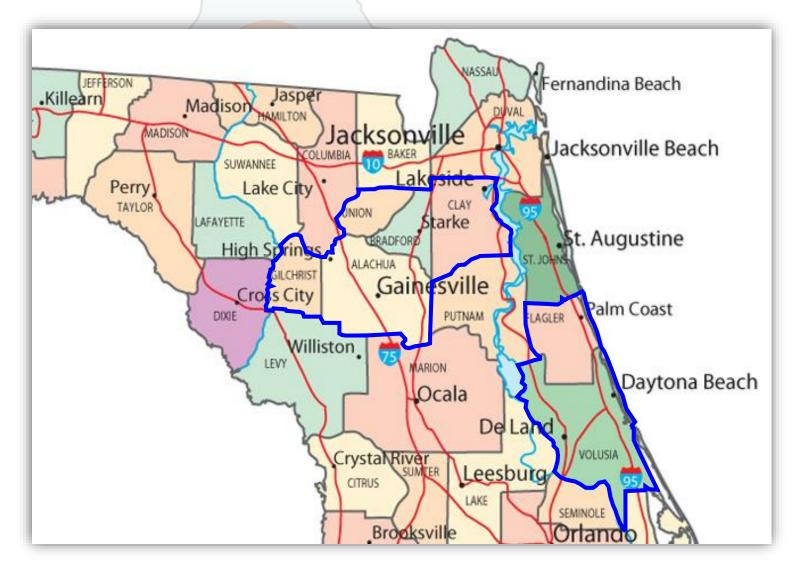


- State-funded cleanup of petroleum hydrocarbon contaminated sites.
- Performance-based contract with FDEP.
- Clean up petroleum-impacted soil & groundwater.
- Seven-county service area managed by ACEPD.
- Technical and financial oversight of environmental contractors.
- 324 petroleum contaminated sites.
- Average cost of clean-up is ~ \$400,000 per site.
- Funds 11 local jobs with a \$954,394 budget.

**Desired Outcome: Clean Water** 



#### Pollution Prevention Division – Petroleum Cleanup 7-County Service Area



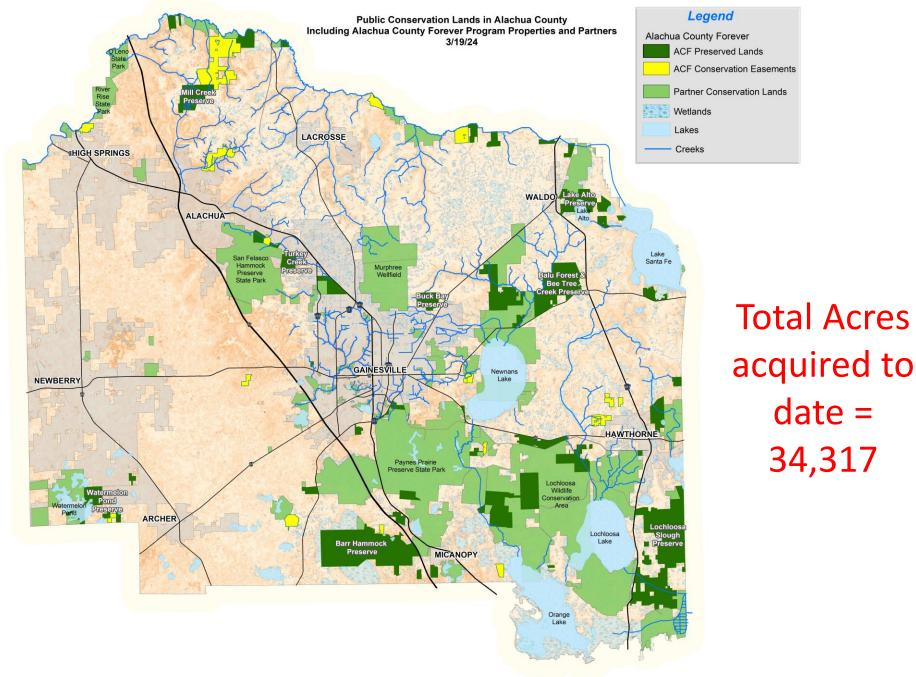


# Alachua County Forever: The Land Conservation and Management Program:


# 24 years and over 34,000 acres protected

Andi Christman Land Conservation and Management Program

# **CONSERVATION SUCCESSES**







# Funded by Four Voter-Supported Initiatives



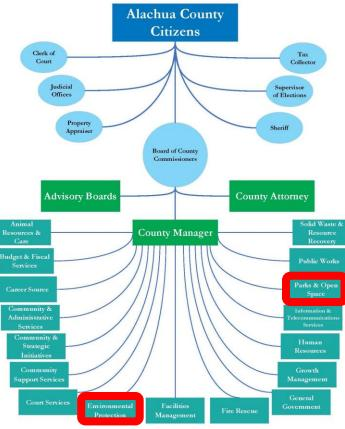
Alachua County Forever	Wild Spaces Public Places 1	Wild Spaces Public Places 2	Wild Spaces Public Places 3
Approved in 2000	Approved in 2008	Approved in 2016	Approved in 2022
\$29 million	~\$15 million	~\$90 million	~\$150 million**
20-year Property tax	2- year ½ cent sales tax	8-year* ½ cent sales tax	10-year ½ cent sales tax***

# 2023-2032 WSPP SURTAX FUNDS SUPPORTING CONSERVATION LANDS & ACTIVE PARKS

#### **Environmental Protection**

- Alachua County Forever Land Acquisition Program
- County Nature Preserves





#### Parks and Open Space

• County Active Parks



# A CORRIDOR-BASED STRATEGY

### Santa Fe River Corridor


- Santa Fe River
- Hornsby Springshed
  Florida Wildlife Corridor
- Lakes Santa Fe and Alto
- Austin Cary Flatwoods
- Lochloosa Creek & Slough

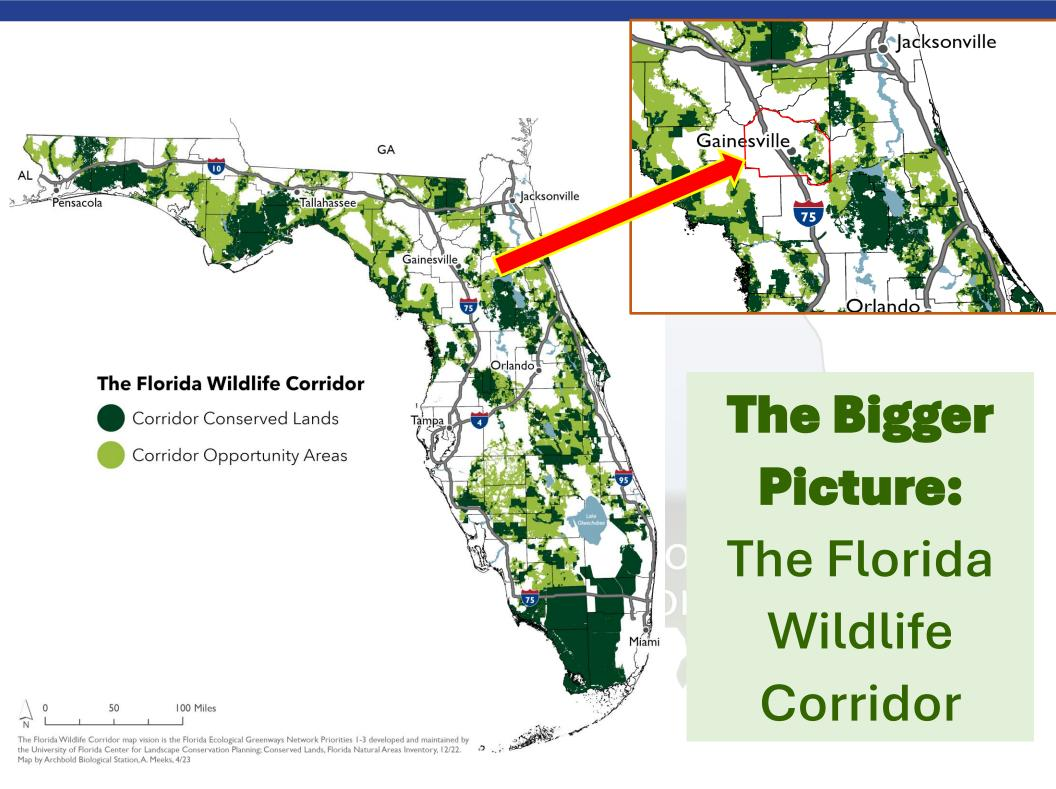
### Southern Corridor

- Barr Hammock
- Watermelon Pond

### **Agriculture Protection Program**

- Strengthening all Corridors
- Water Quality & Recharge
- Local Food Production





# **PRESERVE OPERATIONS/STEWARDSHIP**

- 22 Distinct Preserves Managed by Staff = 24,022 acres
- Lands Managed by Partners = 4,545 acres
- 15 Conservation Easements Managed/Monitored = 5,331 acres
- 22 ACF-acquired Properties with Public Access (County and Partners)
- 13 Public Trailheads & 58 miles of Public Trails (on County Preserves)
- 1,200+ Acres Prescribe Burned Annually
- 3,000+ Acres Invasive Plant Management Annually





FOREVER





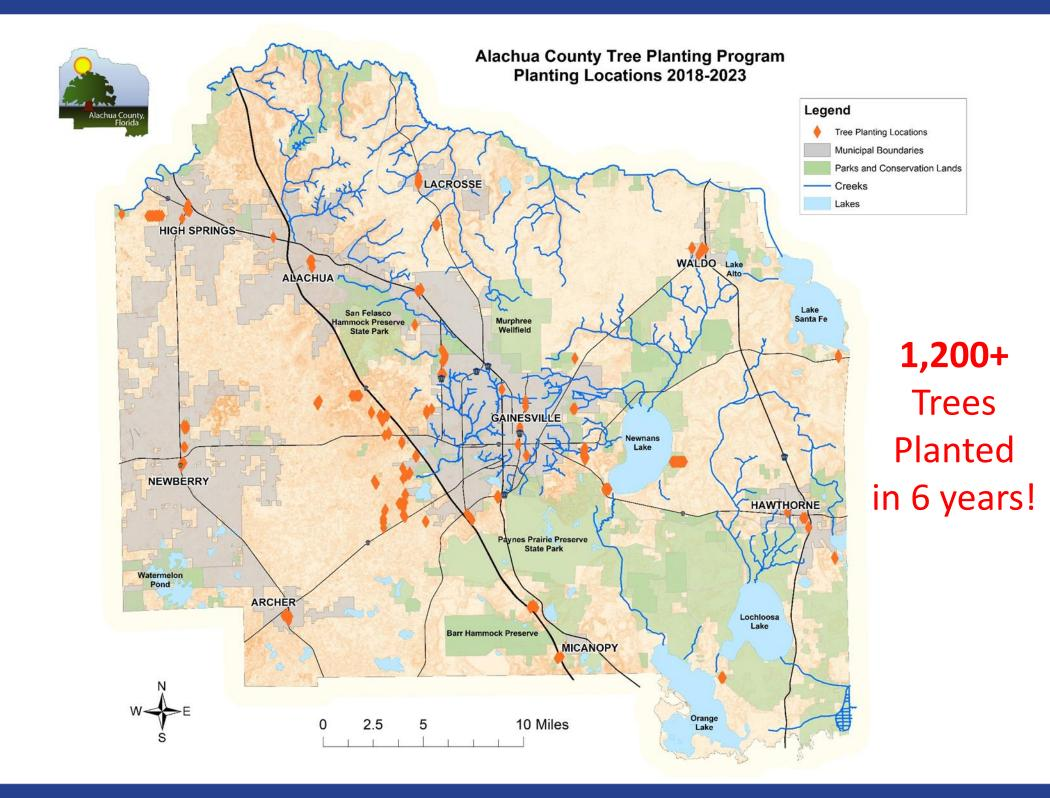


# **Tree Planting Program**

- Funded through the Tree Mitigation fund
- Inventory/confirmation of planting sites
- Tree establishment and care for 3 years
- Technical assistance to partners and sponsors
- Outreach and volunteer engagement







# **Climate Action Planning**

- Climate Vulnerability Assessment and associated Reports are available on the County website:
- <u>https://alachuacounty.us/Depts/</u> <u>epd/Pages/Climate-</u> <u>Initiatives.aspx</u>
- Click on 'Climate Initiatives'



#### Climate Vulnerability Assessment

FINAL REPORT | JULY 2024



# **Climate Action Plan Outline**

### **Major Chapters**

- 1. Energy Efficiency
- 2. Land Use and Transportation
- 3. Natural Resources
- 4. Water
- 5. Waste
- 6. Flooding
- 7. Climate Migration
- 8. Mental Health
- 9. Food Security

Alachua County, Florida

## **Climate Action Plan Outline**

### Themes

- 1. Equity
- 2. Baseline and Targets
- 3. Past and Current Efforts
- 4. Future Strategies and Action Items

Alachua County, Florida

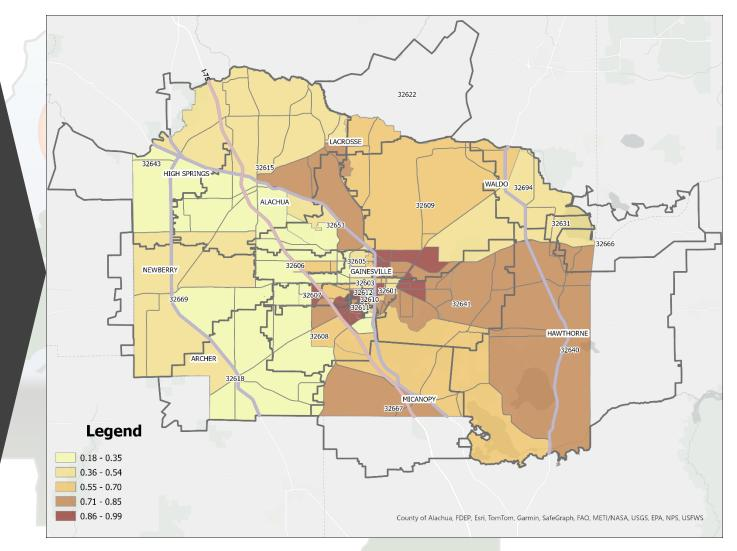
## **Climate Action Plan Timeline**



- Alachua County EPD will hire Resiliency/Climate Position fall of 2024
- Stakeholder feedback will be received at the Climate Summit
- Ongoing Surveys
- Draft CAP will be released late 2024/early 2025
- Dashboard to be released with draft CAP

Climate Action Plan – Energy Burden

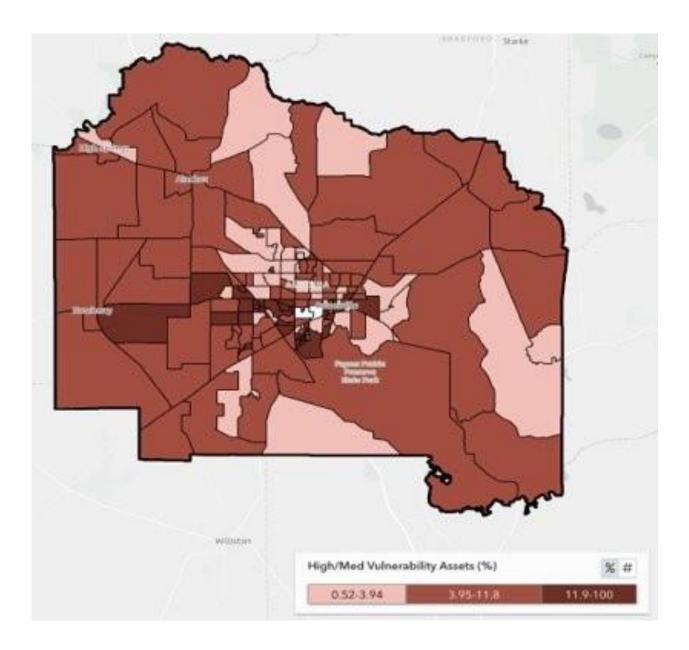
Based on census blocks





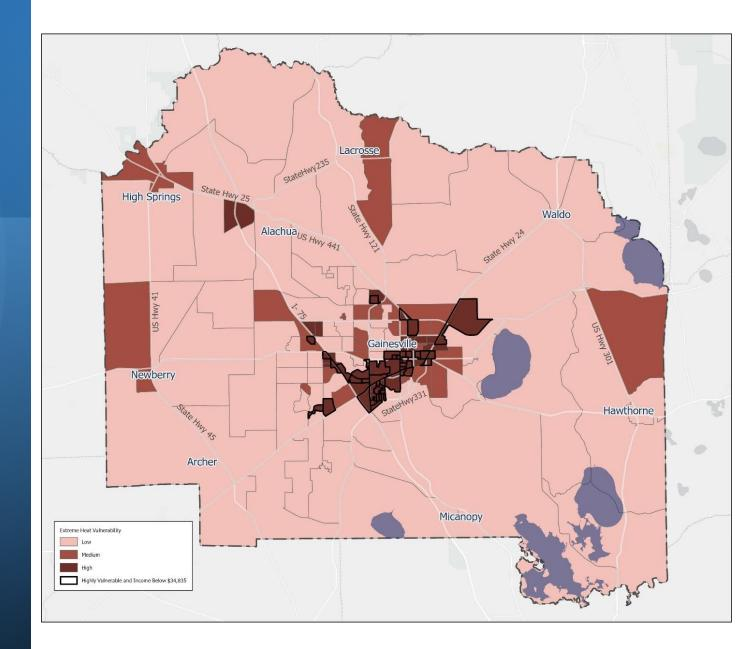
## Climate Action Plan

Vulnerability to Flooding



## Climate Action Plan

Vulnerability to Extreme Heat



## Climate Action Plan

Vulnerability to Extreme Heat

